# Walking the Wild December 2<sup>nd</sup>, 2021 - 7-8:30PM



#### Among Cod Heads and Giants On Norway's Lofoten Islands and Jotunheimen Circuit with Cheryl Talbert

Please mute your audio and turn off your video. The presentation will begin at 7PM.

# Overview

- Take you on a photo tour of two amazing hiking and trekking areas in Norway based on a Mountaineers Global Adventure in 2019.
- Situate you on a map so that you can visualize the route and terrain.
- Give you some basic information about the logistics and requirements of these adventures based on how we did them.

# Lofoten Islands Bodø

Jotunheimen National Park

Oslo

• Lofoten Islands adventure – June 14-25, 2019

in the West state

**Arctic Circle** 

Jotunheimen adventure - June 25-July 6, 2019

### PART 1 of our Norway Adventure: The Lofoten Islands June 14-25, 2019

- Flew into Oslo, then domestic flight to Bodø → Ferry to Moskenes on the southernmost major island of the Lofoten archipelago
- Then 10 days day hiking and backpacking out of 8 different hubs, shuttling by van in between
  - >35 miles and 16,910' gain
- 5 nights tent-camping, 1 night in surfers' cabins, 3 nights in rorbu (converted fishermen's cabins)
- Then flew back to Oslo from Evenes airport (on the islands)



# Oslo Norway (lat. 60°N)

- National capitol & trade hub
- Population 1.7MM in 2021 (30%)
- Founded AD 1040 at the end of the Viking Age - part of Denmark
- Incredible culture, museums, green spaces







#### Gateway Town: Bodø (67°)

- Population 52,560 in 2021, largest city in the world this far north
- Midnight sun from 1 June to 14 July, polar night from early December to early January
- Home of the world's strongest tidal whirlpool, Saltstraumen!
- Incredible street art









# Bodø continued!

• First sampling of amazing local seafood!



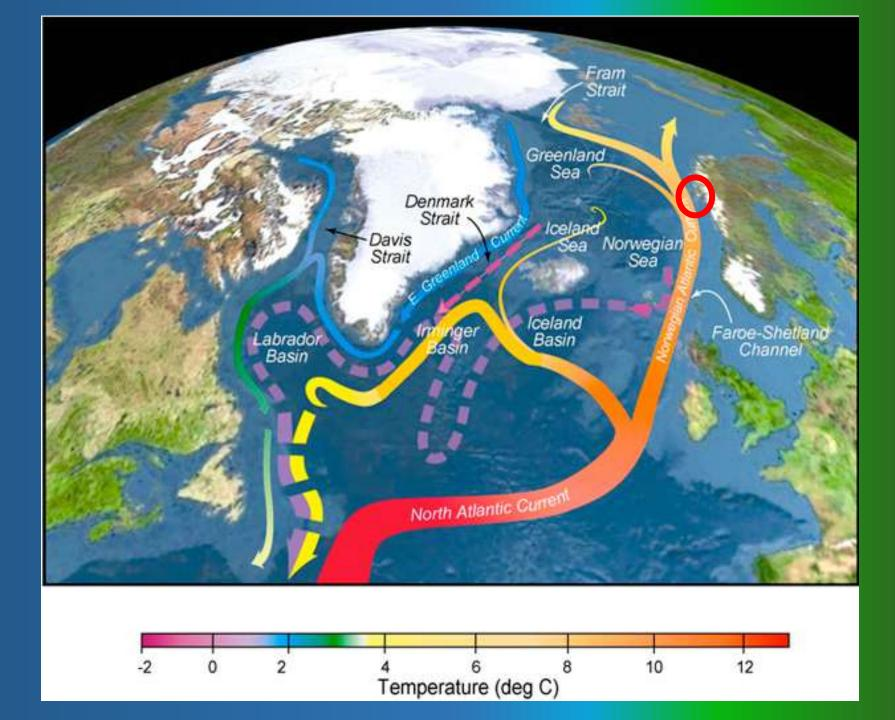




# Lofoten Introduction

- Archipelago of 7 islands with hundreds of fjords and lakes.
- Yosemite-like granite batholiths rise steeply from the sea in all directions.
- 95 miles N of Arctic Circle, but mild and green due to the warm Norwegian-Atlantic current.



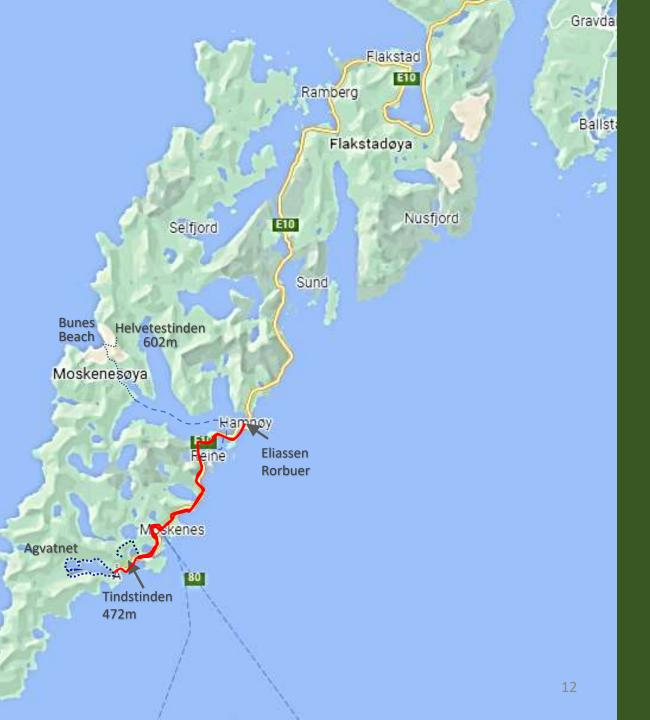






Day 1: Ferry to Moskenes, hike to Tindstinden, drive to Hamnoy for night in rorbuer

Day 2: Hike around Ågvatnet, explore Å, then ferry up Reinefjord to Vindstad, walk to Bunes Beach, hike up Helvetestinden.



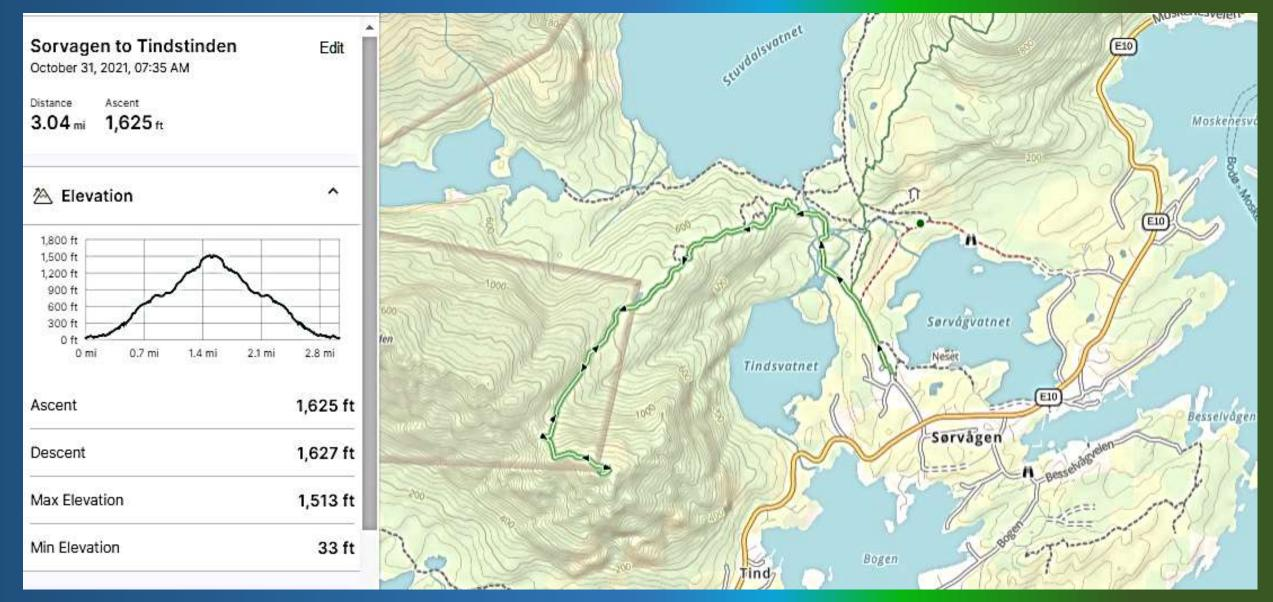
#### Ferry from Bodø to the Lofotens



Pleases, geff Sine Differ all man Direction

Later this day we will hike to the top of this!!

#### **DAY 1.**






## Hiking Tindstinden – day 1

# Bridge over the Reinefjord to Hamnoy and our traditional Rorbuer

# A Stockfish Culture





A 1000-year cod fishing history







Hamnoy, Eliassen Rorbuer and granite cliffs across the Reinefjord



#### **DAY 2.**




# Hike around Ågvatnet





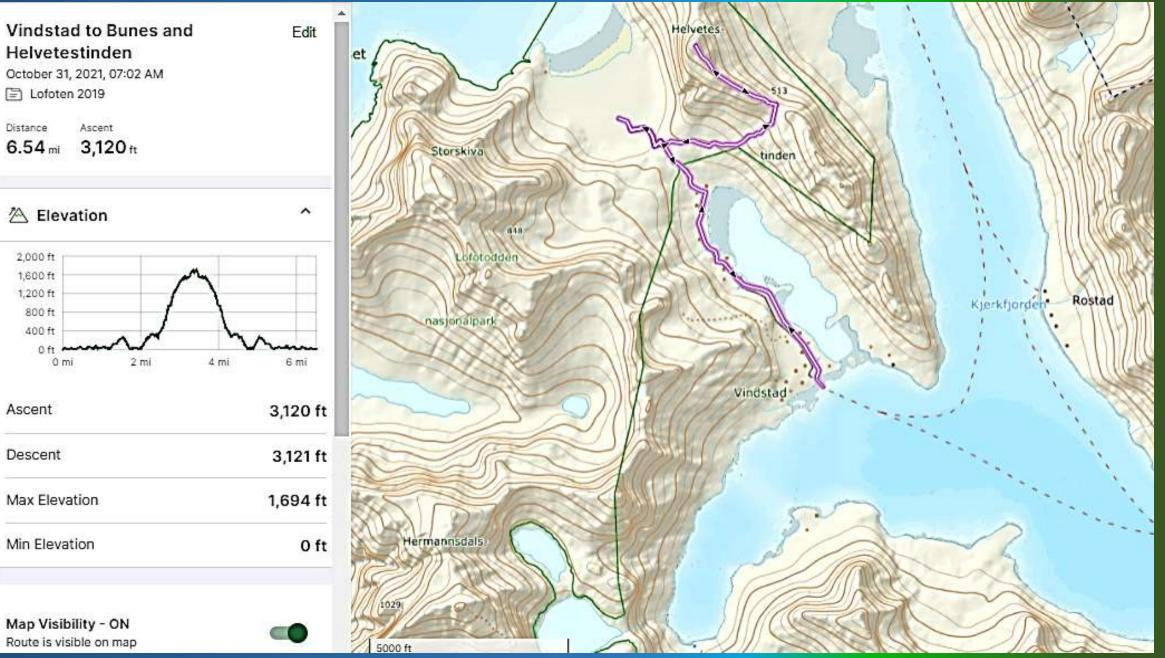






#### Ferry up Reinefjord to Vindstad for hike to Bunes Beach

#### DAY 2-3.



View up Forsfjorden to lookout we would visit 2 days later!

Helvetestind, 602m

#### Cod drying on clothesline!

Walking along the Bunesfjord toward Bunes Beach


1111



# Bunes Beach camp



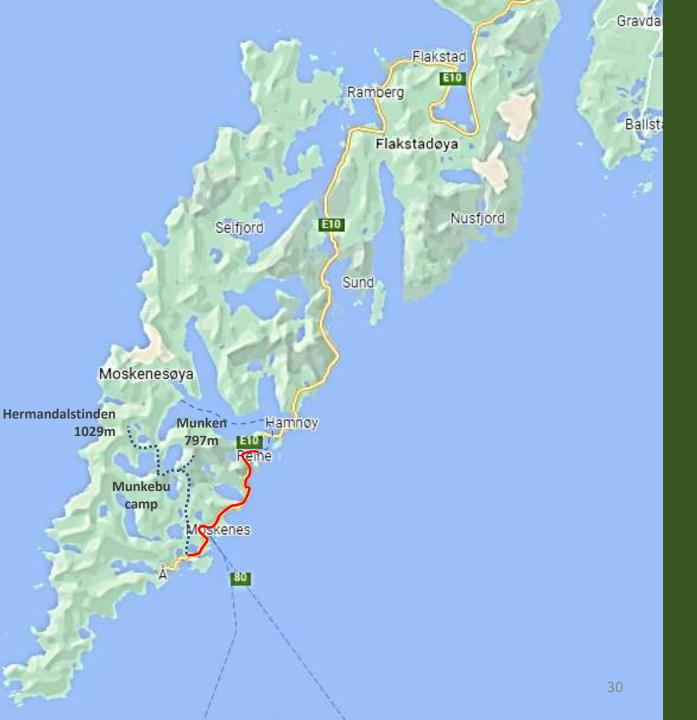
### After-dinner hike up Helvetestinden, 602m





Day 3: Hike/ferry back to Reine, drive 10 mins to Sørvågen, hike to Munkebu camp, hike to base of Hermanstinden and back, climb Munken, camp

Day 4: Walk back to Sørvågen



#### **Bunes Beach**

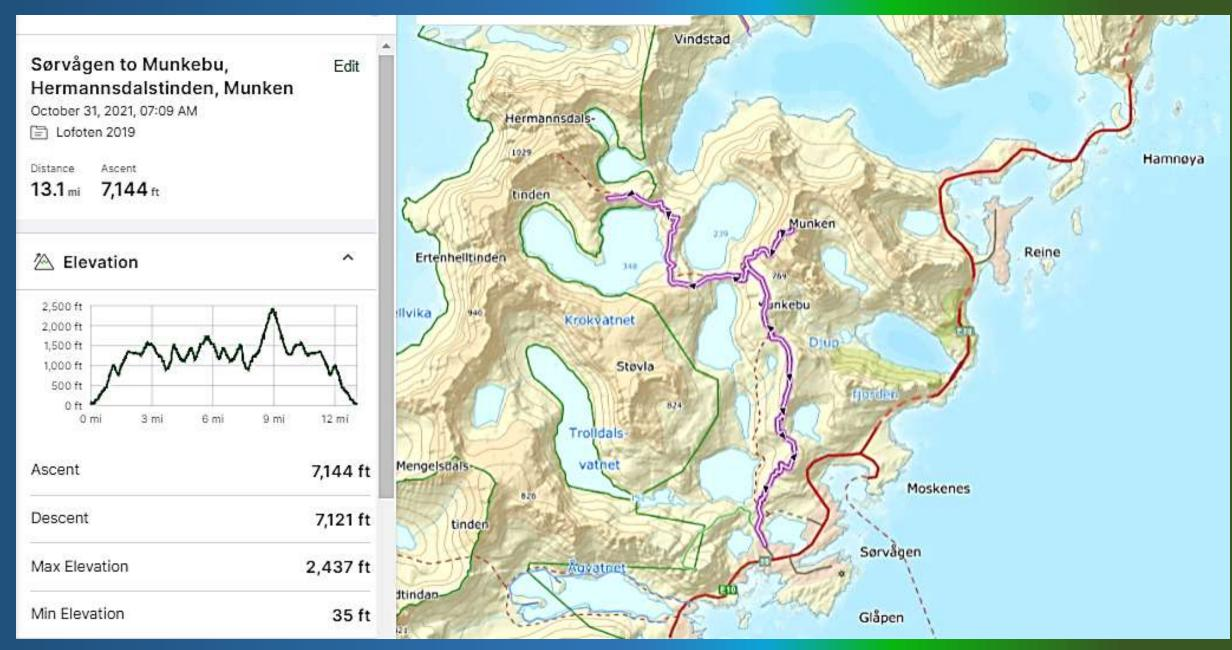
#### Walk back to Vindstad and ferry

#### Ferry side-trip up Kjirkfjorden



# ...for a fabulous café stop!

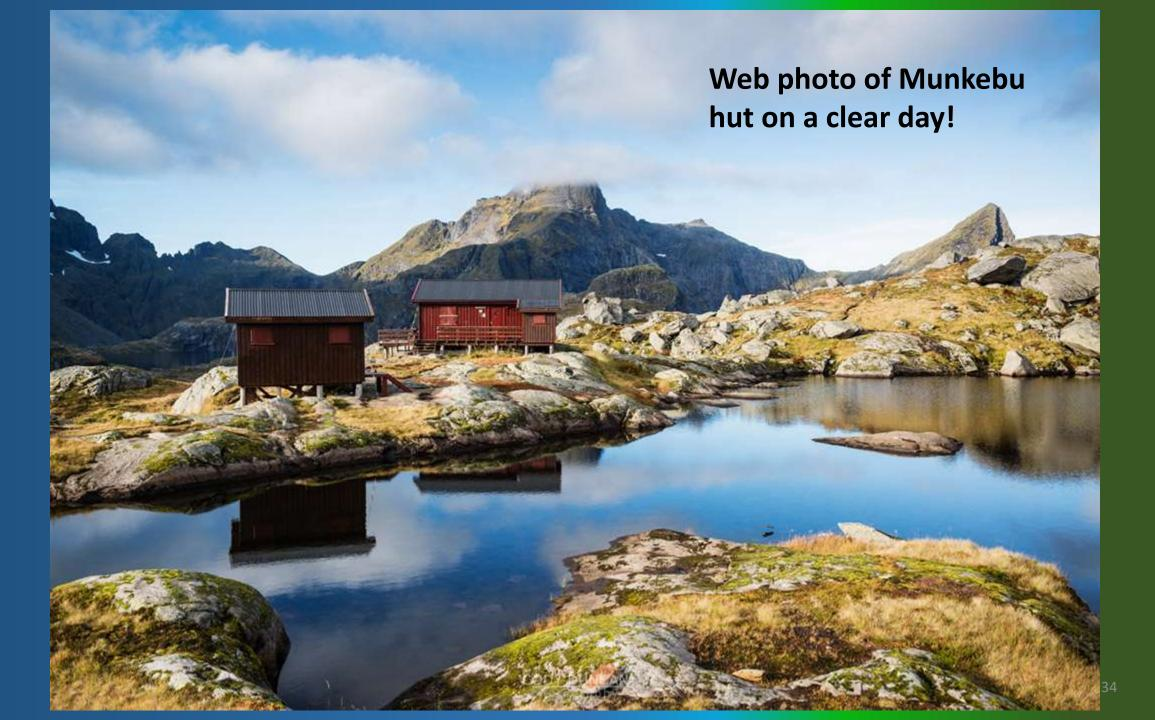
#### DAY 3-4.





5km hike to Munkebu hut and camp nearby at ~500m

PRE



#### Video from our camp

Clear-day web photo of our hiking route from Munkebu camp toward Hermanstinden





Our dayhike from Munken camp toward Hermanstinden



## Our group with Hermanndalstinden in the background



Viewpoint over the Forsfjord toward Vinstad where we started our hike to Bunes beach 2 days before!

## View over the Forsfjord to Vinstad

#### Then back to Munkebu and hike up Munken, 797m



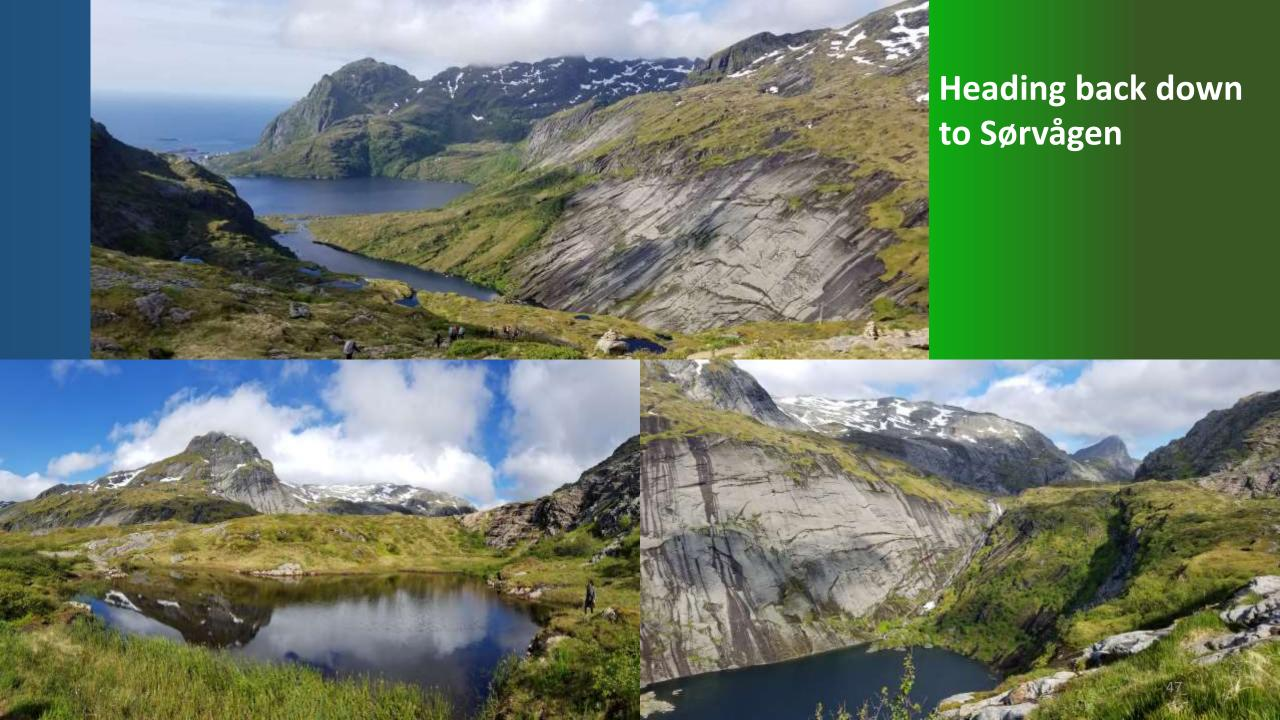




Views from hike to the top of Munken



View of Hermanstinden and Forsfjord from Munken summit ridge Views from Munken summit ridge After a second night at Munken camp we headed back down to Sørvågen



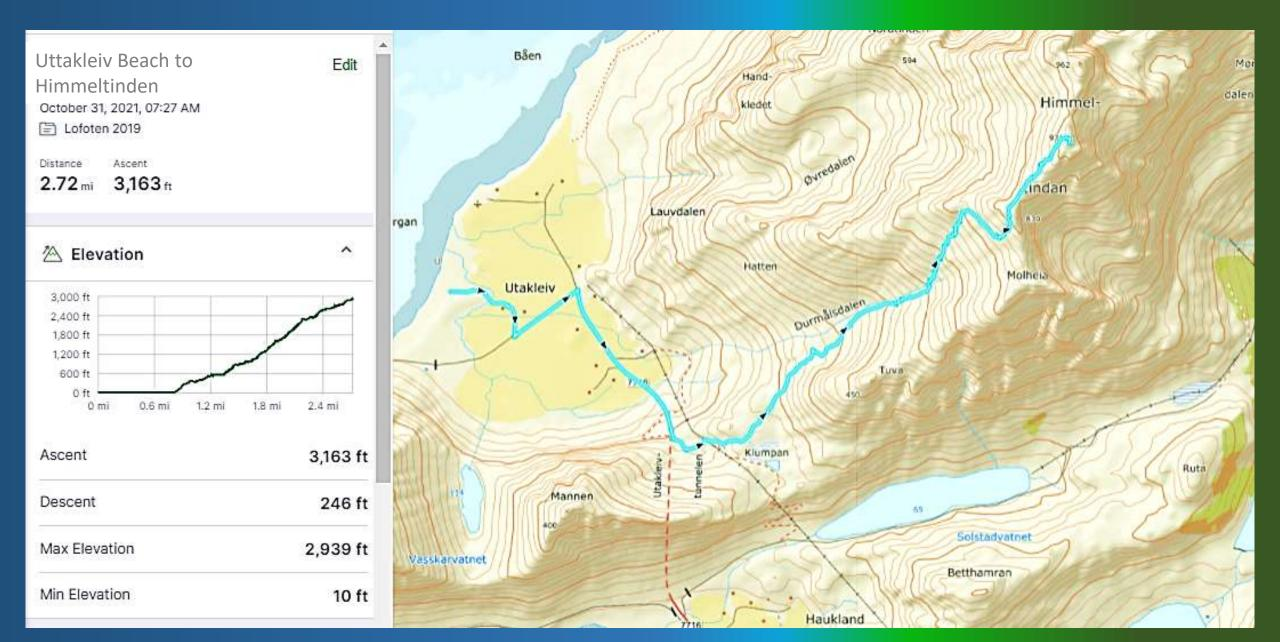




### Setting up camp on Uttakleiv Beach

125

# DAY 4 (continued)



Starting our walk up Himmendalstinden





## From the slopes of Himmeltinden



#### View east from the summit

#### View west from the summit

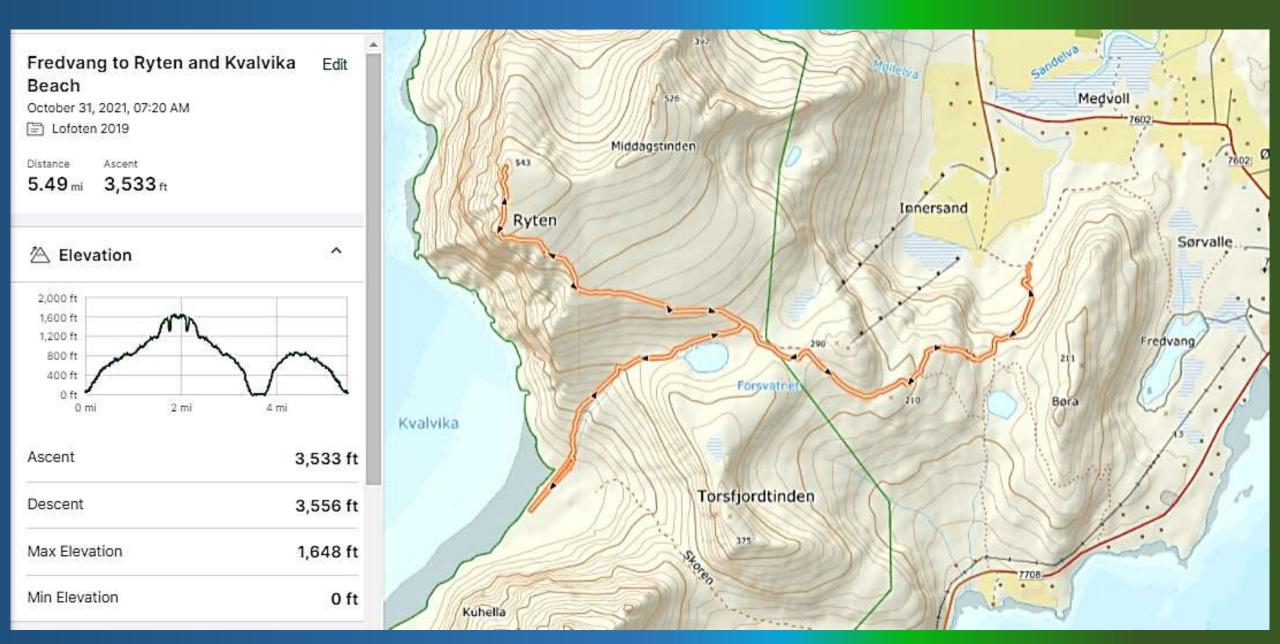




## Dinner at Uttakleiv camp

# Sunset (around 11:30PM)

## **DAY 5.**



# Hike to the summit of Ryten

(manufactory)



Famous Pulpit Rock and view of Kvalvika beach

# Approaching Kvalvika beach

A tiny hut in the rocks built by two young Norwegians when they stayed here for 9 months a few years ago.





Summit of Ryten from Kvalvika beach

13



Day 6: Drive 30 mins to Unstad, hike to Eggum and back, stay at Unstad Arctic Surf cabins.

Day 7: Drive 1 hr Unstad to Henningsvær village, explore, then drive 30 mins to Svolvær – stay in a rorbuer there.



## **DAY 6.**



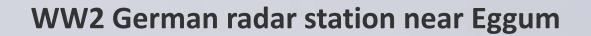


Unstad to Eggum walk

Famous sculpture by Swiss artist Markus Raetz, which changes its form 16 times as the viewer walks around it.









#### The town of Eggum (we didn't go that far)





Views of Unstad's famous Arctic Surf beach and another fantastic meal!





Henningsvaer, population 510




#### **Exploring above Henningsvaer**





Web photo of Henningsvaer and it's famous football pitch!



### Svinoya rorbuer in Svolvær

Hertz

### View from our rorbuer across to Svolvaergeita



## On the ferry to the island of Skrova

#### **DAY 8.**



## Starting our Skrova circuit from the ferry dock



### Hogskrova climb







#### **Glorious beaches on Skrova**

## Finishing our circuit back to the ferry

#### A Norwegian sub seen from our ferry back to Svolvaer

## Lofoten - Highlights

- Easy to get there roads get you close to most hiking/climbing destinations.
- Yosemite-like granite walls all around, surrounded by water and lush green fields.
- Most trails are fairly short but rugged and go straight up. Most summits require at least a bit of scrambling. Lots of boggy sections. Not always well signed.
- Plenty of options for rambling and wild camping much of it off-trail.
  - Rando-Lofoten has an end-to-end backpack itinerary across the Lofotens but lots of road walking.
    We only did a few parts of this route.
- The fishing villages were really picturesque and charming. Don't miss a stay in the rorbuers!
- Great food fish, game meats and lots of fresh vegies. Excellent small supermarkets and cafes.

## Lofoten Planning Tips

- Best combo of favorable temps and low precip is May-June.
  - Also mild (in the 30sF) in Jan-Feb wonderful for arctic surfing, northern lights, snowshoeing and sea eagles!
- Need to book rorbuers well in advance!
- Best to explore with a car (easy to rent on the islands) or bike.
- Best resources for trip planning: Rando-Lofoten.com, 68North.com, several blogs
- Used local outfitter (Hvitserk) to help us finalize our route, make transport and rorbuer bookings, guide us on the safest routes, and give us insights into the culture.
- Brought full overnight gear but only carried daypacks except on our Munkebu overnight. Max pack weight was ~25 lbs (2 days food).
- All our food was purchased at local grocery stores as we went.

# Questions?